### ASX Code: MTB



28 May 2019

#### ORE SORTING TEST WORK ON NXUU DEPOSIT TO BE CONDUCTED BY STEINERT AUSTRALIA

Further to the Ultra Fine Dense Media Separation test work conducted by EXXARO, results of which were released to the market on 24 April 2019, the Company now intends to also trial Sighter Test Work for ore sorting

Ten samples weighing 20.66 kg from six HQ diamond core holes (see Figure 1 attached), drilled into the Nxuu Deposit have been sent for Sighter Test Work (ore sorting test work) to be conducted by STEINERT AUSTRALIA (STEINERT).

The purpose of this Test Work is to trial separating mineralised host quartz wacke from barren quartz wacke.

Each sample will be screened in order to conduct test work on the + 10mm size fraction. Each sample will then be separately scanned through a Fines Combination Sensor Sorter, a Colour 3D Laser Camera and X-ray Transmission Sensors, taking measurements of mineralised particles.

The data acquired will then be uploaded onto STEINERT's software for programme development.

STEINERT's ore sorting programmes have been developed to target material exhibiting dense spots/areas, likely to be detected by the X-ray Transmission Sensor. These dense spots/areas are those likely to be mineralised.

Sensor sorting will be applied to each of the ten samples through applying the sort programmes in order to generate ten mineralised concentrates separated from ten waste concentrates.

The ten mineralised concentrates and the ten waste concentrates will then be sent to a laboratory for assaying to confirm mineral recoveries and grades for Zinc, Lead, Silver, Germanium and Vanadium.

Results from this test work are likely to be available in late June or early July.

If successful, the separation of barren Quartz Wacke from mineralised Quartz Wacke, the host to the mineralisation in the Nxuu Deposit, will reduce tonnages for milling and treatment. This in turn will reduce power requirements, capital costs and overall treatment costs.

The samples the subject of this test work as shown in Figure 1, were originally brought to Australia for the purpose of conducting mineralogical and metallurgical test work on what is believed to be a likely Vanadium grade from Vanadium domains. The content of the Zinc, Lead and Silver in these samples therefore is not necessarily representative of the grades of the primary Zn, Pb, Ag domains which are different to the Vanadium domains. However, the purpose of this Sighter Test Work (ore sorting test work) is to see if it will be successful, regardless of the grade.

## Figure 1

Samples used for STEINERT Ore Sorting Test Work

INTERVAL (m)	Zn (%)	Pb (%)	Ag (g/t)	Ge (g/t)	V2O5 (%)	WEIGHT (g)
3.00 - 4.00	0.39	1.91	5.2	5	0.734	2,379.8
4.00 - 5.00	0.48	2.06	5.5	6	0.842	2,126.5
6.00 - 7.00	0.15	1.26	2.6	5	0.514	1,960.6
8.00 - 9.00	0.23	1.67	9.9	5	0.463	2,655.9
9.00 - 10.00	0.06	1.37	9.6	6	0.443	2,050.9
						11,173.7

#### SECTION 2: NXDD030, 508,800E, 7,821,750N, Dip -90 Deg, Azimuth 0 Deg, EOH 41.95m, RL 1,132m.

The Zn/Pb/Ag content of the above samples was first reported on 5 February 2018, as part of a **7.00m** intersection from **3.00m** – **10.00m**, yielding a Zn/Pb/Ag, Zn equivalent grade of **1.46%**.

The V2O5 content of the above samples was first reported on 10 January 2019, as part of a **22.00m** intersection from **3.00m – 25.00m**, yielding a V2O5 grade of **0.327%**.

SECTION 4: NXDD033, 508,900E, 7,821,750N, Dip -90 Deg, Azimuth 0 deg, EOH 56.95m, RL 1,132m.

INTERVAL	Zn	Pb	Ag	Ge	V2O5	WEIGHT
(m)	(%)	(%)	(g/t)	(g/t)	(%)	(g)
50.00 - 50.63	0.53	0.29	3.2	3	0.071	1,753.3

The Zn/Pb/Ag content of the above sample has not previously been reported as the grade is below the Zn equivalent grade of 1% low cut applied by the Company.

The V2O5 content of the above sample was first reported on 10 January 2019, as part of a **6.62m** intersection from **47.00m – 53.62m**, yielding a V2O5 grade of **0.118%**.

SECTION 1: NXDD037, 508,700E, 7,821,750N, Dip -90 Deg, Azimuth 0 Deg, EOH 41.95m, RL 1,133m.

INTERVAL	Zn	Pb	Ag	Ge	V2O5	WEIGHT
(m)	(%)	(%)	(g/t)	(g/t)	(%)	(g)
15.00 - 16.00	0.53	0.49	14.0	3	0.155	2,102.8

The Zn/Pb/Ag content of the above sample was first reported on 5 February 2018, as part of a **23.00m** intersection from **10.00m – 33.00m**, yielding a Zn/Pb/Ag, Zn equivalent grade of **1.47%**.

The V2O5 content of the above sample was first reported on 10 January 2019, as part of a **15.00m** intersection from **7.00m – 22.00m** yielding a V2O5 grade of **0.140%**.

SECTION 3: NXDD039, 508,850E, 7,821,750N, Dip -90 Deg, Azimuth 0 Deg, EOH 53.95m, RL 1,132m.

INTERVAL	Zn	Pb	Ag	Ge	V2O5	WEIGHT
(m)	(%)	(%)	(g/t)	(g/t)	(%)	(g)
49.07 – 50.00	2.43	0.36	3.6	3	0.026	1,859.8

The Zn/Pb/Ag content of the above was first reported on 5 February 2018, as part of an **18.02m** intersection from **33.60m – 51.62m**, yielding a Zn/Pb/Ag, Zn equivalent grade of **2.94%**.

The V2O5 content of the above was first reported on 10 January 2019, as part of a **2.55m** intersection from **49.07m** – **51.62m** yielding a V2O5 grade of **0.107%**.

SECTION 2: NXDD040, 508,900E, 7,821,850N, Dip -90 Deg, Azimuth 0 Deg, EOH 38.35m, RL 1,131m

INTERVAL	Zn	Pb	Ag	Ge	V2O5	WEIGHT
(m)	(%)	(%)	(g/t)	(g/t)	(%)	(g)
29.88 - 31.00	0.85	1.47	3.7	4	0.463	1,735.9

The Zn/Pb/Ag content of the above was first reported on 5 February 2018, as part of an **11.86m** intersection from **21.14m – 33.00m**, yielding a Zn/Pb/Ag, Zn equivalent grade of **2.82%**.

The V2O5 content of the above was first reported on 10 January 2019, as part of a **4.12m** intersection from **29.88m** – **34m**, yielding a V2O5 grade of **0.393%**.

SECTION 1: NXDD043, 508,750E, 7,821,800N, Dip -90 Deg, Azimuth 0 Deg, EOH 38.35m, RL 1,131m

INTERVAL	Zn	Pb	Ag	Ge	V2O5	WEIGHT
(m)	(%)	(%)	(g/t)	(g/t)	(%)	(g)
15.00 - 16.00	0.43	0.98	7.1	3	0.302	2,036.9

The Zn/Pb/Ag content of the above was first reported on 5 February 2018, as part of a **4.43m** intersection from **15.00m** – **19.43m**, yielding a Zn/Pb/Ag, Zn equivalent grade of **2.23%**.

The V2O5 content of the above was first reported on 10 January 2019, as part of a **7.43m** intersection from **12.00m** – **19.43m**, yielding a V2O5 grade of **0.127%**.

The total weight of all of the above samples submitted for Sighter Test Work amounts to 20.66 kg.

For details of the above Drill Holes refer to **Figure 2** which is followed by Drill Hole Section diagrams.

### CALCULATION OF THE NXUU DEPOSIT RECOVERABLE VANADIUM PENTOXIDE ( $V_2O_5$ ) GRADE

- Through applying the factor of 1.785 to all previous Vanadium metal assay grades reported under both the 2004 and 2012 JORC Codes, the Company has calculated the VANADIUM PENTOXIDE V<sub>2</sub>O<sub>5</sub> grades (as shown in Figure 2, Sections 1, 1A, 2, 3 and 4).
- Based on metallurgical test work recovery results confirmed by ALS Laboratories, the Company has then discounted the V<sub>2</sub>O<sub>5</sub> grades to 80% to show the V<sub>2</sub>O<sub>5</sub> RECOVERABLE grades as shown (in brackets) in Sections 1, 1A, 2, 3 and 4.

The Vanadium mineral DESCLOIZITE can be treated on site to produce  $V_2O_5$  which can then be sold as a marketable product

# CALCULATION OF THE NXUU DEPOSIT RECOVERABLE ZINC EQUIVALENT GRADE APPLYING A 1% ZINC EQUIVALENT LOW CUT

The Zinc Equivalent Grade for the Nxuu Deposit includes grades of Zinc, Lead and Silver (as shown in **Figure 1 and Sections 1, 1A, 2, 3 and 4**) calculated by applying the average of five trading days LME closing prices for Zinc and Lead and the five trading days of USA closing prices for Silver from 22 to 26 January 2018. Zinc and Lead grade values were then discounted to 93% to reflect the **RECOVERABLE** value based on metallurgical test work conducted by AMMTEC. The Silver grade values were then discounted to 70% to reflect the **RECOVERABLE** value of Silver as achieved in similar deposits. (See Estimated Silver Recovery below)

- LME average closing Zinc price of US\$ 3,464/t, being US\$ 34.64 per 1% was reduced to US\$32.21 per 1% to reflect a recovery of 93% as demonstrated in previous metallurgical test work conducted by AMMTEC.
- LME average closing Lead price of US\$ 2,611/t, being US\$ 26.11 per 1% was reduced to US\$24.28 per 1 % to reflect a recovery of 93% as demonstrated in previous metallurgical test work conducted by AMMTEC.
- USA average Day Trade closing Silver price of US\$ 17.23/oz, being US\$ 0.55/g reduced to US\$0.38/g to reflect a recovery of 70% based on recovery performance of similar deposits. (Refer to Estimated Silver Recovery below)

Combined total discounted US\$ value of each assay including any or all of Zinc, Lead and Silver was then divided by the discounted calculated Zinc price of US\$32.21 per 1% to arrive at the **RECOVERABLE** Zinc Equivalent Grade. Only resulting grades of over 1% Zinc Equivalent grade were then applied in determining widths of mineralised intersections reported to ASX.

### Zinc Equivalent Recoverable Grade - Calculation Formula

- US\$ Zinc price/t divided by 100 = US \$ Zinc price per 1% X 93% Recovery X Zinc Grade % = US\$A
- US\$ Lead price/t divided by 100 = US \$ Lead price per 1% X 93% Recovery X Lead Grade % = US\$B
- US\$ Silver price/oz divided by 31.1 = US \$ Silver price per gram X 70% Recovery X Silver Grade g/t = US\$C

# US\$A + US\$B + US\$ C divided by US\$A = Zinc Equivalent Grade

### Metallurgical Recovery Test Work for Zn/Pb from the Nxuu Deposit

Five metres of halved HQ drill core (34m – 39m) from drill hole NXDD003 and eight metres of halved HQ drill core (17m – 25m) from drill hole NXDD005 (Refer to **Figure 2 and Sections 1 and 3**), which holes are 308m apart, were composited and subjected to metallurgical test work conducted by AMMTEC in 2010 and 2011. This showed that at 75 micron grind size 93% Zinc was recovered to solution in 12 hours through tank acid leaching at 25 deg C (ambient Botswana temperature) using 30kg/t acid suitable for solvent extraction/electrowinning (SX/EW), together with a lead compound. Both the lead compound and zinc metal recovered on site can be transported in bulk to a railhead.

This information has previously been released to the market as follows:

**11 February 2010.** The Company released to the market results from mineralogical test work conducted by AMMTEC. This confirmed that Zinc was contained in the Zinc oxide mineral Smithsonite.

**5 March 2010**. The Company released to the market results from metallurgical test work conducted by AMMTEC. This confirmed that the Zinc oxide mineral Smithsonite was amenable to on site solvent extraction/electro winning with a recovery rate of 93%.

**30** January **2012**. The Company released to the market in its December 2011 Quarterly Report results from further test work conducted by AMMTEC. This further confirmed that 93% Zinc was recoverable through on site solvent extraction/electro winning and that a compound containing 93% of the Lead was recoverable from Cerussite which was able to be transported from site in bulk.

**12 April 2012.** The Company advised that at the request of ASX and in accordance with the JORC Code requirements, further information in respect of metallurgical recoveries was included in the Kihabe–Nxuu Resource Statement (2004 JORC Code). Since that time, when quoting the 2004 JORC Code resource, the following has been included:

#### • Nxuu Metal Recoveries

In the Nxuu Deposit which is totally oxidised 93% Zn and 93% Pb mineralisation is recovered in 12 hours through acid leach (bench scale test work AMMTEC) with the potential to produce Zn metal on site through SX/EW

#### **Estimated Silver Recovery**

The estimated silver recovery at the totally oxidised Nxuu Deposit and the Oxide Zone of the Kihabe Deposit is based on the silver recoveries achieved at the Minera San Christobal Mine's totally oxidised Toldos ore body in Bolivia. In 2016 Joselyn Riquelme PhD, did extensive mineralogical, metallurgical and selective flotation test work on Toldos ore at the University of Queensland, achieving a Silver recovery rate of 83.80%. (University of Queensland, Improved process development for complex silver ores through systematic, advanced mineral characterisation; Jocelyn Andrea Quinteros Riquelme, B. Eng (Mineral Processing) and Metallurgical Engineer, December 2014).

The Company is of the opinion that all the elements included in the RECOVERABLE Zn equivalent calculations for the Nxuu Deposit have reasonable potential to be recovered and sold.

# **R&D** Tax Incentive Refund

The Company has now received \$70,000 as an R&D Tax Incentive Refund for costs incurred during the year to 30 June 2018.

These costs were relative to the subsequent mineralogical and metallurgical test work conducted by ALS Laboratories on the Vanadium content of the Nxuu Deposit. The results of the mineralogical test work were released to the market on 12 December 2018 and the initial results of the metallurgical test work were released to the market on 10 January 2019.

#### Forward Looking Statement:

This report contains forward looking statements in respect of the projects being reported on by the Company. Forward looking statements are based on beliefs, opinions, assessments and estimates based on facts and information available to management and/or professional consultants at the time they are formed or made and are, in the opinion of management and/or consultants, applied as reasonably and responsibly as possible as at the time that they are applied.

Any statements in respect of Ore Reserves, Mineral Resources and zones of mineralisation may also be deemed to be forward looking statements in that they contain estimates that the Company believes have been based on reasonable assumptions with respect to the mineralisation that has been found thus far. Exploration targets are conceptual in nature and are formed from projection of the known resource dimensions along strike. The quantity and grade of an exploration target is insufficient to define a Mineral Resource. Forward looking statements are not statements of historical fact, they are based on reasonable projections and calculations, the ultimate results or outcomes of which may differ materially from those described or incorporated in the forward looking statements. Such differences or changes in circumstances to those described or incorporated in the forward looking statements may arise as a consequence of the variety of risks, uncertainties and other factors relative to the exploration and mining industry and the particular properties in which the Company has an interest.

Such risks, uncertainties and other factors could include but would not necessarily be limited to fluctuations in metals and minerals prices, fluctuations in rates of exchange, changes in government policy and political instability in the countries in which the Company operates.

#### **Other important Information**

**Purpose of document**: This document has been prepared by Mount Burgess Mining NL (MTB). It is intended only for the purpose of providing information on MTB, its project and its proposed operations. This document is neither of an investment advice, a prospectus nor a product disclosure statement. It does not represent an investment disclosure document. It does not purport to contain all the information that a prospective investor may require to make an evaluated investment decision. MTB does not purport to give financial or investment advice.

**Professional advice:** Recipients of this document should consider seeking appropriate professional advice in reviewing this document and should review any other information relative to MTB in the event of considering any investment decision.

**Forward looking statements**: This document contains forward looking statements which should be reviewed and considered as part of the overall disclosure relative to this report.

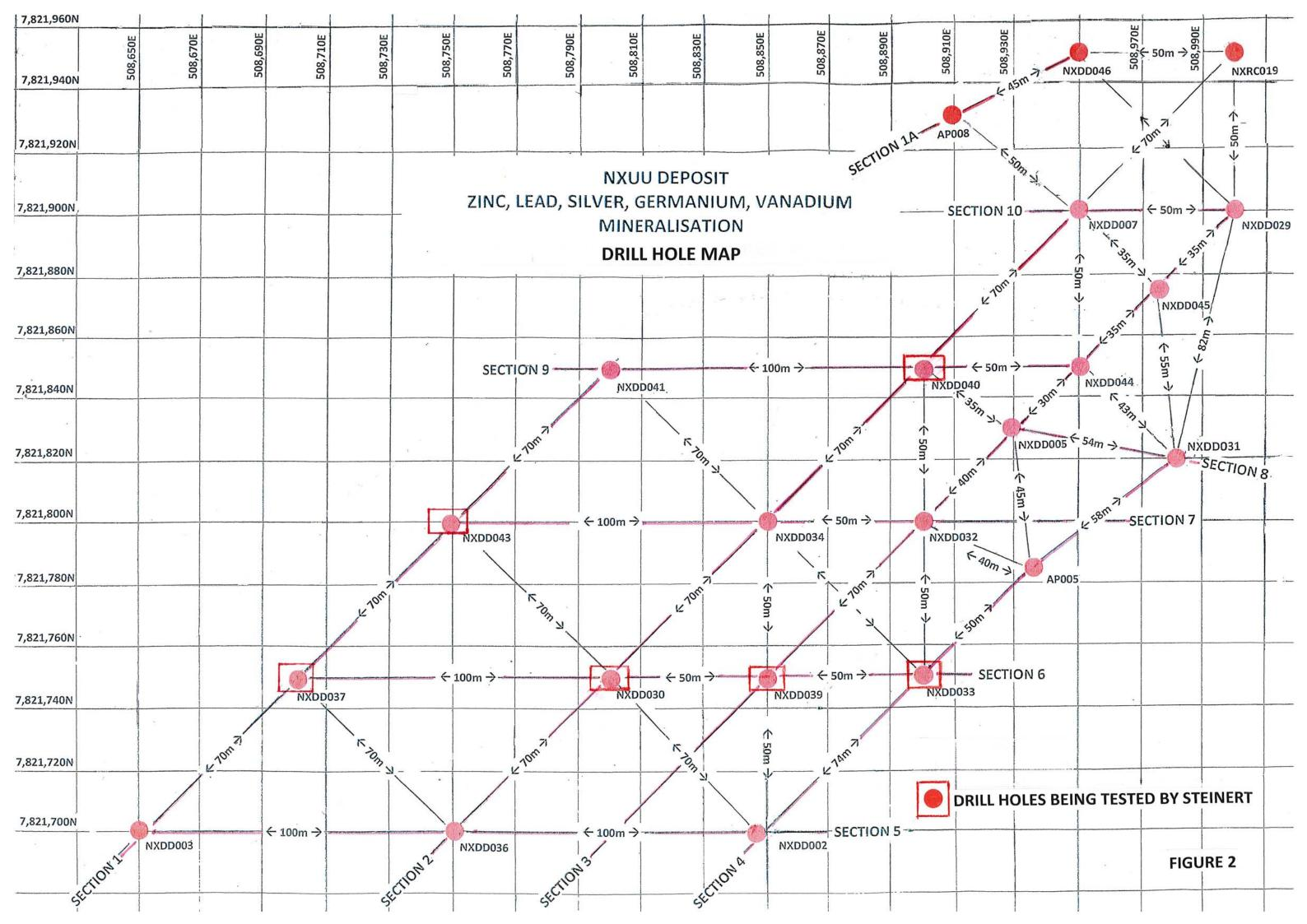
**Disclaimer:** Neither MTB nor any of its officers, employees or advisors make any warranty (express or implied) as to the accuracy, reliability and completeness of the information contained in this document. Nothing in this document can be relied upon as a promise, representation or warranty.

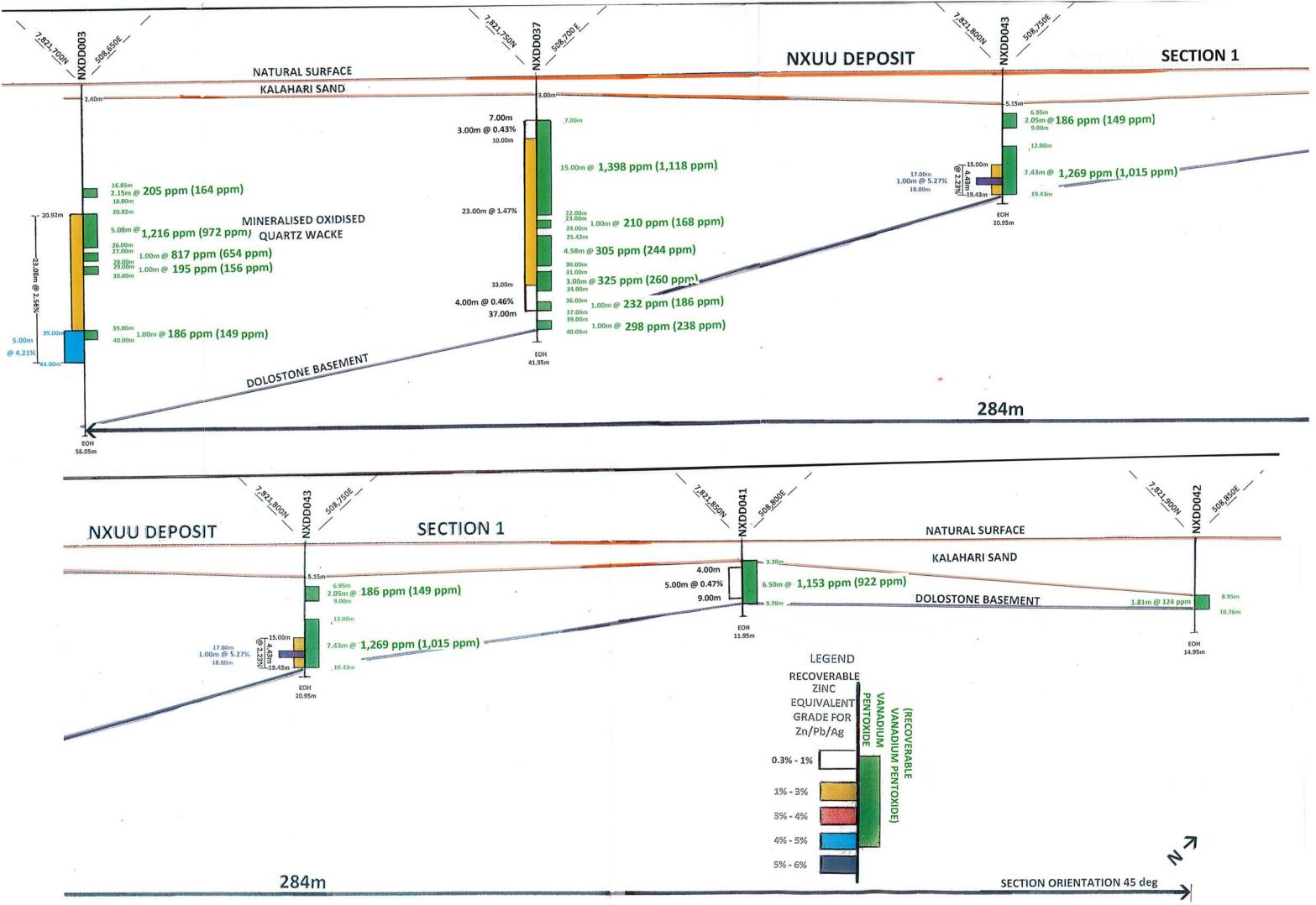
**Proprietary information**: This document and the information contained therein is proprietary to MTB.

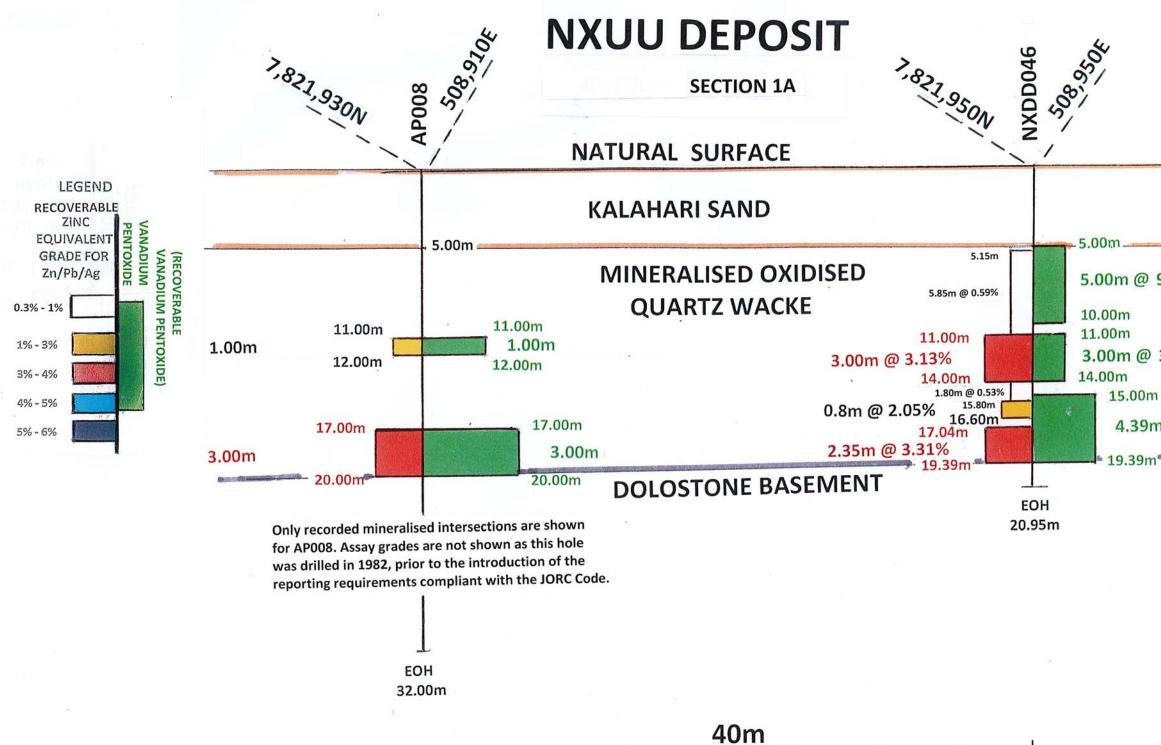
#### **Competent Person's Statement:**

Mr Chris Campbell-Hicks, Metallurgist, FAusIMM (CP Metallurgy), MMICA, Non-Executive Director of the Company, who reviewed the content of the announcement, has sufficient experience that is relevant to the style of mineralisation and type of deposit under consideration and to the activity being undertaken to qualify as a Competent Person as defined in the 2102 Edition of the JORC Code and has consented to the inclusion in respect of the matters based on the information in the form and context in which it appears.

Mr Campbell-Hicks has for a number of years whilst working with Coffey Mining and other consultancies and companies made contributions to numerous Scoping Studies, Pre-feasibility Studies and Feasibility Studies under the 2004 JORC Code, the 2012 JORC Code and the Canadian National Instrument (NI 43-101). As such he qualifies as a Competent Person for reporting on matters pertaining to metallurgy, process engineering and interpretation of test work results and data for the establishment of Design Criteria for such studies.





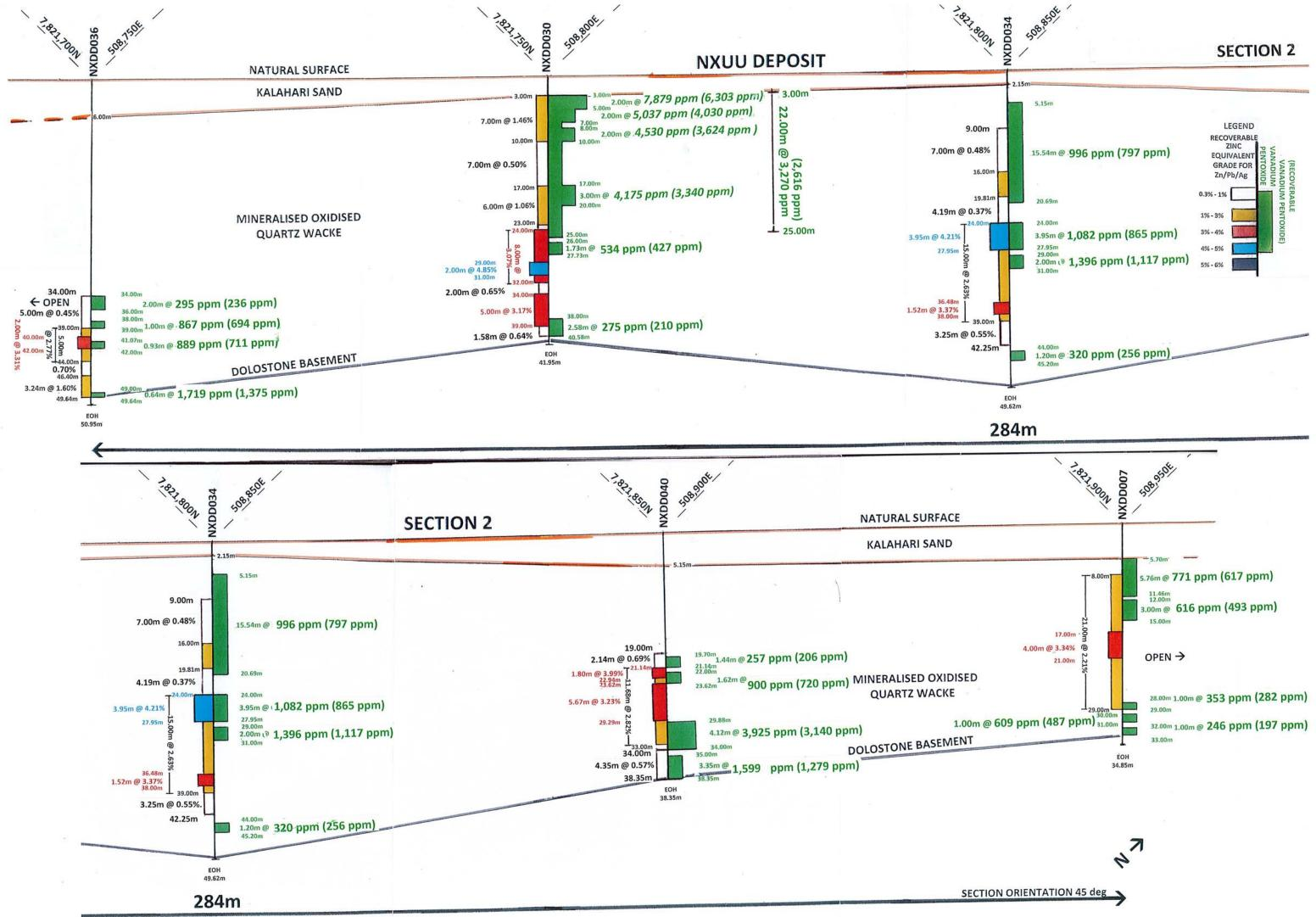


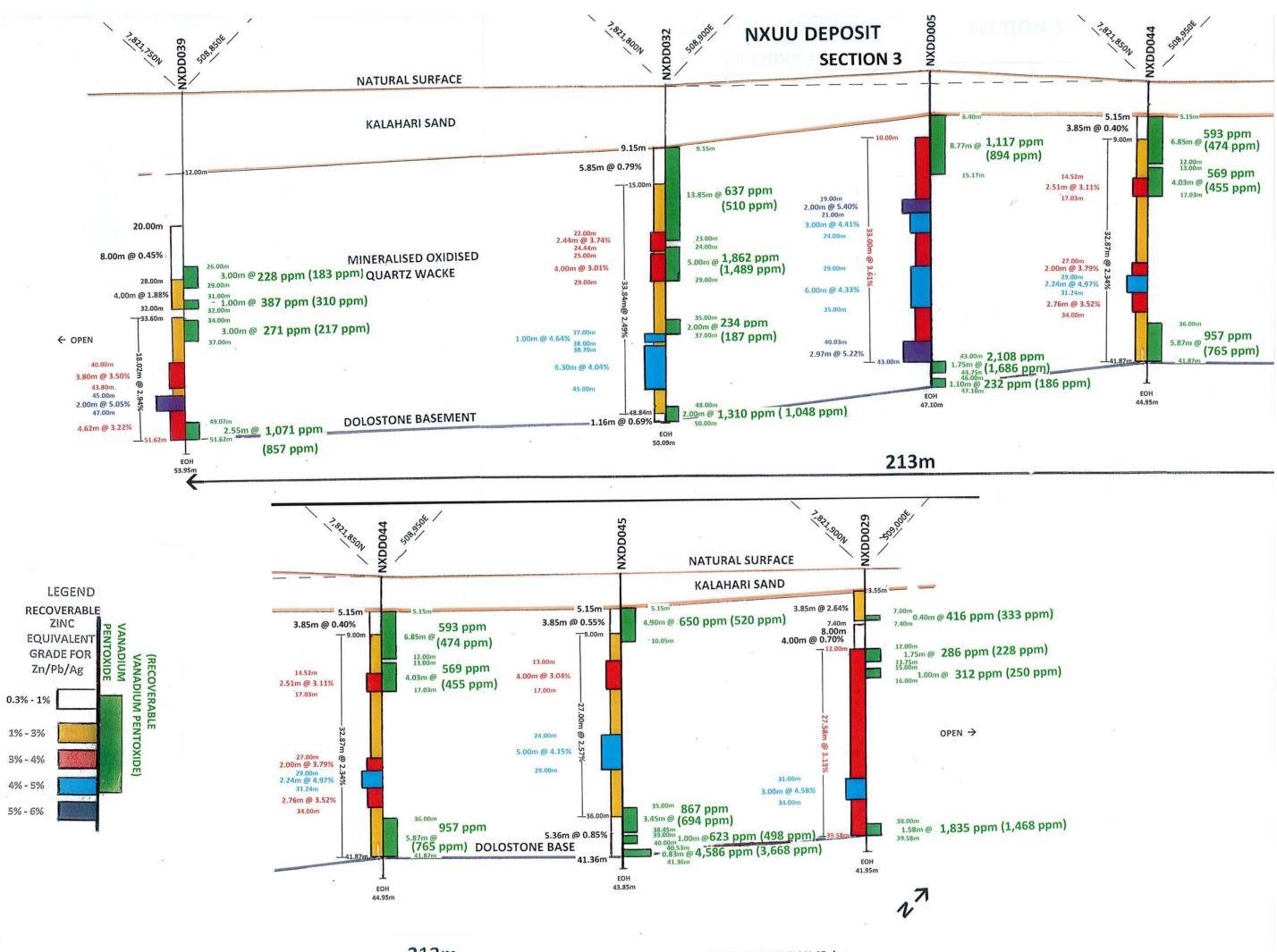
5.00m @ 909 ppm (727 ppm)

3.00m @ 343 ppm (274 ppm)

4.39m @ :3,222 ppm (2,578 ppm)

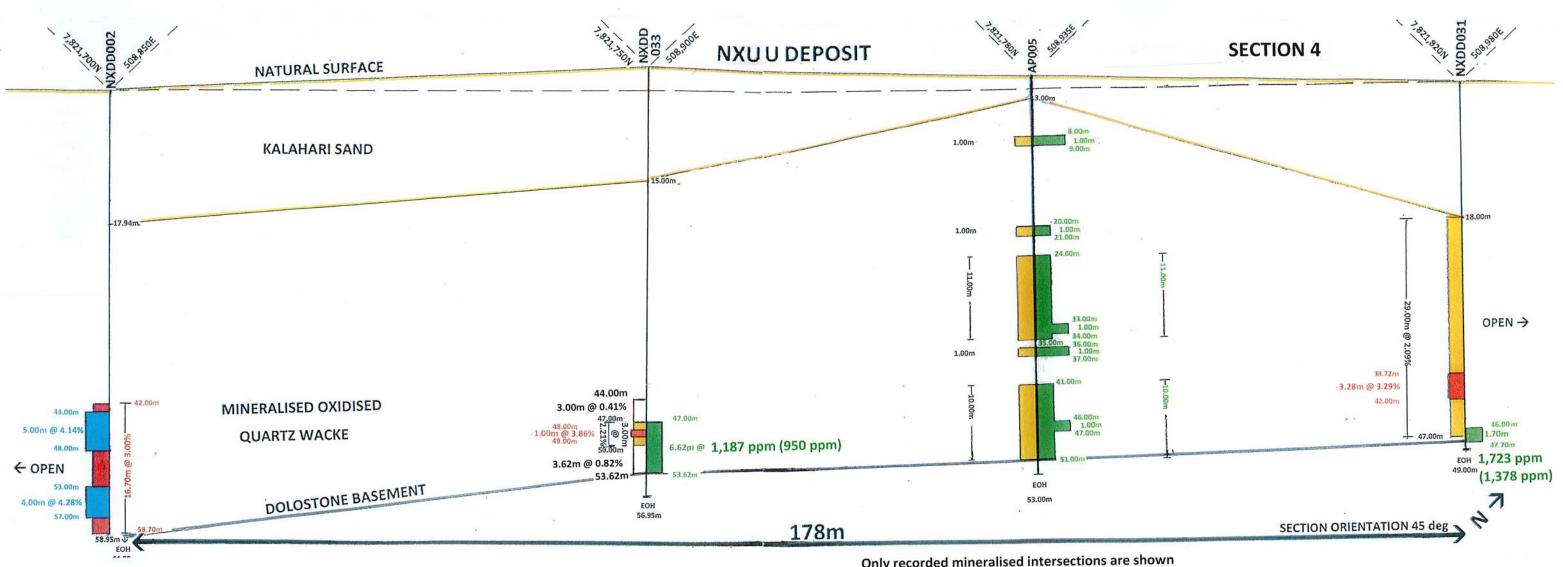
19.39m



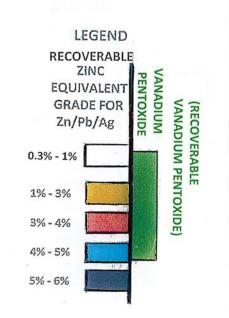


213m

SECTION ORIENTATION 45 deg



Only recorded mineralised intersections are shown for AP005. Assay grades are not shown as this hole was drilled in 1982, prior to the introduction of the reporting requirements compliant with the JORC Code.



#### The following extract from the JORC Code 2012 Table 1 is provided for compliance with the Code requirements for the reporting of drilling results.

Section 1 Sampling Techniques and Data (Criteria in this section apply to all succeeding sections).

Criteria	JORC code explanation	Commentary
Sampling techniques	Nature and quality of sampling (eg cut channels, random chips, or specific specialised industry standard measurement tools appropriate to the minerals under investigation, such as down hole gamma sondes, or handheld XRF instruments, etc). These examples should not be taken as limiting the broad meaning of sampling. • Include reference to measures taken to ensure sample representivity and the appropriate calibration of any measurement tools or systems used. • Aspects of the determination of mineralisation that are Material to the Public Report. • In cases where 'industry standard' work has been done this would be relatively simple (eg 'reverse circulation drilling was used to obtain 1 m samples from which 3 kg was pulverised to produce a 30 g charge for fire assay'). In other cases more explanation may be required, such as where there is coarse gold that has inherent sampling problems. Unusual commodities or mineralisation types (eg submarine nodules) may warrant disclosure of detailed information.	<ul> <li>Mount Burgess Mining Diamond Core Holes</li> <li>HQ Diamond Core was marked and collected in sample trays, visually logged and cut in half. Samples were collected as nominal 1m intervals but based on visible geology with minimum samples of 0.3m and maximum samples of 1.3m. Half of each core was retained on site in core trays and the other half was double bagged and sent to Intertek Genalysis Randburg, South Africa where they were crushed. A portion of each intersection sample was then pulverised to p80 75um and sent to Intertek Genalysis for assaying via ICPMS/OES for Ag/Co/Cu/Ga/Ge/In/Pb/V/Zn.</li> <li>Mount Burgess Mining Diamond Core Samples submitted to STEINERT Australia for Metallurgical Test Work</li> <li>The remainder of the crushed samples were then sent from Intertek Genalysis Randburg to Intertek Genalysis Maddington, Western Australia where they were then collected by the Company for storage. Samples from various intersections from six drill holes NXDD030, NXDD033, NXDD037, NXDD039, NXDD040 and NXDD043 as shown in Figure 1, were selected by the Company for submission to STEINERT Australia for metallurgical test work. These samples were chosen to determine if Sighter Test Work developed by STEINERT could be used to pre-concentrate zinc, lead, silver, germanium and vanadium pentoxide mineralization prior to milling and flotation.</li> <li>Results of the Metallurgical Test Work will be reported on once available:</li> </ul>
	Drill type (eg core, reverse circulation, open-hole hammer, rotary air blast, auger, Bangka, sonic, etc) and details (eg core diameter, triple or standard tube, depth of diamond tails, face-sampling bit or other type, whether core is oriented and if so, by what method, etc).	Mount Burgess Mining Diamond Core Holes HQ diameter triple tube was used for diamond core drilling. As all holes drilled into the Nxuu deposit were vertical holes the diamond core was not orientated.
Drill sample recovery	Method of recording and assessing core and chip sample recoveries and results assessed. • Measures taken to maximise sample recovery and ensure representative nature of the samples. • Whether a relationship exists between sample recovery and grade and whether sample bias may have occurred due to preferential loss/gain of fine/coarse material	Mount Burgess Mining Diamond Core Holes Sample recoveries were in general high and no unusual measures were taken to maximise sample recovery other than the use of triple tube core. Mount Burgess believes there is no evidence of sample bias due to preferential loss/gain of fine/coarse material.
Logging	Whether core and chip samples have been geologically and geotechnically logged to a level of detail to support appropriate Mineral Resource estimation, mining studies and metallurgical studies. • Whether logging is qualitative or quantitative in nature. Core (or costean, channel, etc) photography. • The total length and percentage of the relevant intersections logged.	Mount Burgess Mining Diamond Core Holes Holes were logged in the field by qualified Geologists on the Company's log sheet template and of sufficient detail to support future mineral resource estimation: Qualitative observations covered Lithology, grain size, colour, alteration, mineralisation, structure. Quantitative logging included vein percent. SG calculations at ~5m intervals were taken in the DD holes. All holes were logged for the entire length of hole. Logs are entered into MTBs GIS database managed by MTB in Perth.

Sub-sampling	If core, whether cut or sawn and whether quarter, half or all core taken. • If	Mount Burgess Mining Diamond Holes
techniques and sample preparation	non-core, whether riffled, tube sampled, rotary split, etc and whether sampled wet or dry. • For all sample types, the nature, quality and appropriateness of the sample preparation technique. • Quality control procedures adopted for all sub-sampling stages to maximise representivity of samples. • Measures taken to ensure that the sampling is representative of the in situ material collected, including for instance results for field duplicate/second-half sampling. • Whether sample sizes are appropriate to the grain size of the material being sampled	HQ Core was sawn in half on site. Half of each core was retained on site in core trays and the other half was double bagged and labelled noting Hole# and interval both within the bag and on the bag. Sample bags were then placed in larger bags of ~40 individual samples and the larger bag also labelled describing the contents. Field duplicates were inserted at regular intervals. All samples currently being reported on were assayed for Ag/Co/Cu/Ga/Ge/In/Pb/V/Zn.
Quality of	•The nature, quality and appropriateness of the assaying and laboratory	All Mount Burgess Samples
assay data and laboratory	procedures used and whether the technique is considered partial or total •For geophysical tools, spectrometers, hand-held XRF instruments, etc, the	All samples were sent to Intertek Genalysis Perth, for assaying according to the following standard techniques:
tests		<ul> <li>(a) Ore grade digest followed by ICP – OES finish for Silver, Lead, Vanadium &amp; Zinc</li> <li>(b) Nitric acid/hydrofluoric acid specific digest for Germanium and Indium</li> <li>(c) Also 4 acid digest for silver, lead, zinc, germanium and gallium followed by AAS</li> </ul>
		Mount Burgess quality control procedures include following standard procedures when sampling, including sampling on geological intervals, and reviews of sampling techniques in the field.
		The current laboratory procedures applied to the Mount Burgess sample preparation include the use of cleaning lab equip. w/ compressed air between samples, quartz flushes between high grade samples, insertion of crusher duplicate QAQC samples, periodic pulverised sample particle size (QAQC) testing and insertion of laboratory pulp duplicates QAQC samples according to Intertek protocols.
		Intertek inserts QA/QC samples (duplicates, blanks and standards) into the sample series at a rate of approx. 1 in 20. These are tracked and reported on by Mount Burgess for each batch. When issues are noted the laboratory is informed and investigation conducted defining the nature of the discrepancy and whether further check assays are required. The laboratory completes its own QA/QC procedures and these are also tracked and reported on by Mount Burgess. Acceptable overall levels of analytical precision and accuracy are evident from analyses of the routine QAQC data
Verification of	The verification of significant intersections by either independent or	All Mount Burgess Samples
sampling and assaying	alternative company personnel. • The use of twinned holes. • Documentation of primary data, data entry procedures, data verification, data storage (physical and electronic) protocols. • Discuss any adjustment to	Assay results for samples were received electronically from Intertek Genalysis and uploaded into MTB's database managed by MTB at its Perth Office.
assay data.		Analytical results for Vanadium (V) from diamond core holes being reported on have now been converted to V2O5 (Vandium Pentoxide) by multiplying the Vanadium grades by 1.785.
Location of	Accuracy and quality of surveys used to locate drill holes (collar and down-	All Mount Burgess Holes
data points	hole surveys), trenches, mine workings and other locations used in Mineral Resource estimation. • Specification of the grid system used. • Quality and adequacy of topographic control.	Drill hole collar locations were recorded at the completion of each hole by hand held Garmin 62S GPS with horizontal accuracy of approx. 5 metres • Positional data was recorded in projection WGS84 UTM Zone 34S. The accuracy provided by the system employed is sufficient for the nature of the exploratory program. Downhole surveys were not conducted.
Data spacing	Data spacing for reporting of Exploration Results. • Whether the data	All Mount Burgess Holes

and	spacing and distribution is sufficient to establish the degree of geological and	Mount Burgess drilling campaigns were undertaken to validate historical drilling as well as to acquire further data
distribution	grade continuity appropriate for the Mineral Resource and Ore Reserve estimation procedure(s) and classifications applied. • Whether sample compositing has been applied.	for future resource estimation. The data spacing and distribution is currently insufficient to establish the degree of geological and grade continuity appropriate for the estimation of Mineral Resources compliant with the 2012 JORC Code. Additional drilling is planned to determine the extent of mineralisation and estimate a Mineral Resource compliant with the JORC Code. Sample compositing was conducted on four Nxuu deposit drill holes, following receipt of assays from Intertek Genalysis, for the purpose of mineralogical and metallurgical test work.
Orientation of data in relation to geological structure	Whether the orientation of sampling achieves unbiased sampling of possible structures and the extent to which this is known, considering the deposit type. • If the relationship between the drilling orientation and the orientation of key mineralised structures is considered to have introduced a sampling bias, this should be assessed and reported if material.	All Mount Burgess Holes Mineralisation was typically intersected at -90 degrees at the Nxuu Deposit and the Company believes that unbiased sampling was achieved.
Sample security	The measures taken to ensure sample security.	All Mount Burgess Holes Samples were taken by vehicle on the day of collection to MTB's permanent field camp, and stored there until transported by MTB personnel to Maun from where they were transported via regular courier service to laboratories in South Africa.
Audits or reviews	The results of any audits or reviews of sampling techniques and data.	All Mount Burgess Holes An independent Geologist was engaged to review sampling and logging methods on site at the commencement of the program.

Section 2 Reporting of Exploration Results (Criteria listed in the preceding section also apply to this section).

Criteria	JORC Code Explanation	Commentary
Mineral tenement and land tenure status	ownership including agreements or material issues with third parties such as joint ventures, partnerships, overriding royalties, native title	The Kihabe-Nxuu Project is located in north-western Botswana, adjacent to the border with Namibia. The Project is made up of one granted prospecting licence - PL 43/2016, which covers an area of 1000 sq km. This licence is 100% owned and operated by Mount Burgess. The title is current at the time of release of this report, with a renewal granted to 31 December 2020 with a right to apply for a further two year renewal to 31 December 2022.
		PL 43/2016 is in an area designated as Communal Grazing Area.
	The security of the tenure held at the time of reporting along with any known impediments to obtaining a licence to operate in the area.	The licence is in good standing and no impediments to operating are currently known to exist.
Exploration done by other parties	Acknowledgment and appraisal of exploration by other parties.	The Geological Survey of Botswana undertook a program of soil geochemical sampling in 1982. As a result of this program, Billiton was invited to undertake exploration and drilling activities in and around the project area. Mount Burgess first took ownership of the project in 2003 and has undertaken exploration activities on a continual basis since then.
Geology	Deposit type, geological setting and style of mineralisation.	The Kihabe-Nxuu Project lies in the NW part of Botswana at the southern margin of the Congo craton The Gossan Anomaly is centred on an exposed gossan within the project. To the north of the project are granitoids, ironstones, quartzites and mica schists of the Tsodilo Hills Group covered by extensive recent Cainozoic sediments of the Kalahari Group. Below the extensive Kalahari sediments are siliciclastic sediments and igneous rocks of the Karoo Supergroup in fault bounded blocks.
Drill hole Information		Information material to the understanding of the exploration results reported by Mount Burgess is provided in the text of the public announcements released to the ASX. No material information has been excluded from the announcements.

Criteria	JORC Code Explanation	Commentary
	down hole length and interception depth hole length If the exclusion of this information is justified on the basis that the information is not Material and this exclusion does not detract from the understanding of the report, the Competent Person should clearly explain why this is the case.	
Data aggregation methods	averaging techniques, maximum and/or minimum grade truncations (eg cutting of high grades) and cut-off grades are usually Material and should be stated. Where aggregate intercepts incorporate short lengths of high grade results and longer lengths of low grade results, the procedure used for such aggregation should be stated and some typical examples of such aggregations should be shown in detail. The assumptions used for any reporting of metal equivalent values should be clearly stated.	All Mount Burgess Holes No data aggregation methods have been used. Vanadium results are reported without a top cut but the Company has used 100 ppm as a bottom cut. Vanadium Pentoxide results are reported by multiplying the Vanadium results by 1.785.
Relationship between mineralisation widths and intercept lengths	These relationships are particularly important in the reporting of Exploration Results. If the geometry of the mineralisation with respect to the drill hole angle is known, its nature should be reported. If it is not known and only the down hole lengths are reported, there should be a clear statement to this effect (eg 'down hole length, true width not known').	The geometry of the mineralisation with respect to the drill hole angle is typically at -90 degrees at the Nxuu Deposit which is considered representative
Diagrams	Appropriate maps and sections (with scales) and tabulations of intercepts should be included for any significant discovery being reported These should include, but not be limited to a plan view of drill hole collar locations and appropriate sectional views.	<ul> <li>Billiton Percussion Holes pre-fixed AP</li> <li>The Company has no available information for these holes other than collar and survey data and assay results</li> <li>All Mount Burgess Holes</li> <li>Appropriate maps, sections and mineralised drill intersection details are provided in public announcements released to the ASX. Refer to the Company's website <u>www.mountburgess.com</u>.</li> </ul>

Criteria	JORC Code Explanation	Commentary
Balanced reporting	Where comprehensive reporting of all Exploration Results is not practicable, representative reporting of both low and high grades and/or widths should be practiced to avoid misleading reporting of Exploration Results.	Exploration results reported in Mount Burgess public announcements and this report are comprehensively reported in a balanced manner.
Other Substantive Exploration Data	Other exploration data, if meaningful and material, should be reported including (but not limited to): geological observations, geophysical survey results, geochemical survey results, bulk samples – size and method of treatment, metallurgical test results, bulk density, ground water, geotechnical and rock characteristics, potential deleterious or contaminating substances.	
Further work	The nature and scale of planned further work (eg tests for lateral extensions or depth extensions or large-scale step-out drilling). Diagrams clearly highlighting the areas of possible extensions, including the main geological interpretations and future drilling areas, provided this information is not commercially sensitive.	